Equipping Staff with Tablets

2016 Lucity User Conference Jerry Biedenbender, GIS Coordinator SD1



Background

- SD1
 - Service area
 - Boone, Kenton, & Campbell Counties
 - These counties boarder the Ohio river
 - Sewer
 - 1,600 +/- miles of pipe
 - 46,000 +/- Structures
 - 121 pump Stations
 - 15 flood Stations
 - 3 Regional Treatment Plants
 - 8 Small Package Plants
 - Storm
 - 440 +/- Miles of Pipe
 - 32,000 +/- Structures



Background Continued

1999 purchased GBA in – (January)

1999 Completed implementation – (November)

2011 Purchased Lucity Web in – (November)

2012 Implemented Lucity Web – (January)

2014 Configuring mobile Android – (January)

2015 Deployed mobile Android – (February)

2016 Deployed Android Warehouse app – (August)


Modules

- Work
- Sewer
- Storm
- Equipment
- Fleet
- Facility
- Mobile
- Warehouse
- General
- GIS


SD1's Workforce



Tablet



Android Tablet Progress



As of September 2016

48 tablets deployed

Tablet

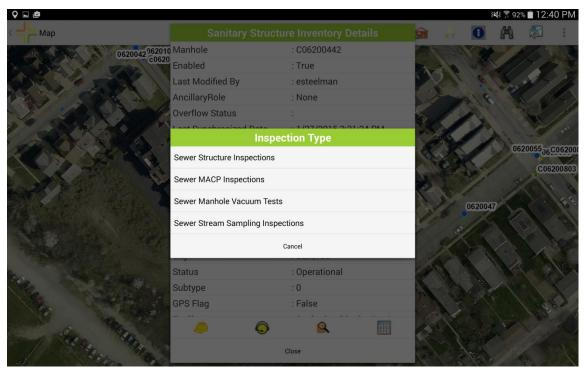
Benefits

- Streamline processes
- Saves time
- Speed
- Accuracy
- Data integrity
- Real time connections
- Linked Photos

Obstacles to overcome

- Screen issues
- Camera issues
- Verizon Cell connection issues
- Battery issues
- Lack of IT support
- Photo Size.

Structure inspections



	Inspected E	
Condition Assessment	4 555	Ray Simpson
	Condition Assessment	
Surcharge		Unable To Inspect
No	雷	·
Weather	Debris	Depth (in.)
1 Dry	4	1
Debris in Roadway	F	Offset Dist
1 No	- Frame	0
Cover Frame Fit		ng Method Req
Good	雷	
Cover Condition	Frame Condition	Seal Condition
	Sound Frame Cond	
✓ Sound Cover Cond		
✓ Sound Cover Cond		Sound Seal Cond
✓ Sound Cover Cond	Cracked Frame	
☐ Cracked Cover	Cracked Frame	
Cracked Cover	Cracked Frame	
☐ Cracked Cover☐ Broken Cover	☐ Cracked Frame ☐ Broken Frame	

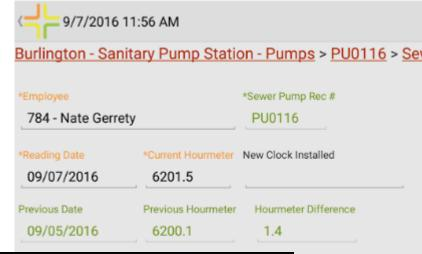
Additional Comments
THERE IS OLD ASPHALT & CONCRETE IN BOTTOM OF

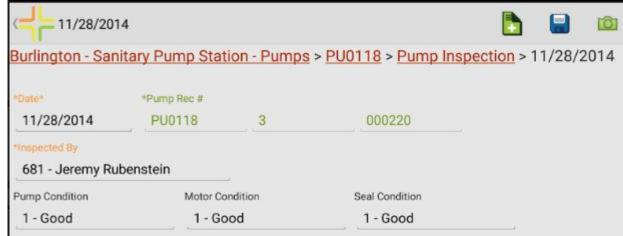
SSO Inspections



Pump Stations

- Station Inspections
- Pump Inspections
- Pump Readings
- Generator Readings





Field Locations

- 16-018460				b		Q :
Open Location Re	equests > 16-0	18460				
Assets (1) Work	Order Tasks (1)	Work Orders (0)	Work Order Tracking (5)	Comments (0)	PM/Work Templ	late (0) Worl
General Information						
Work Order #		*Category				
16-018460		2100	Sewer line locations Q	5		
Status		Problem				
2 - New Work	Order	1202	Locate line			
Status Date	Status Time	Main Task				
09/06/2016	1:58 PM				Q	
Location Tab						
Cause			*Comment	From Request		
1003	Construction	/Utility Work		e back yard. Mel	issa,	
*Supervisor			513-260)-3591		
570	Doug Malone		Q			
Lead Worker						
383	Mark Griffith		Q	8		
Requested By						

Trouble calls





Plant equipment assessment





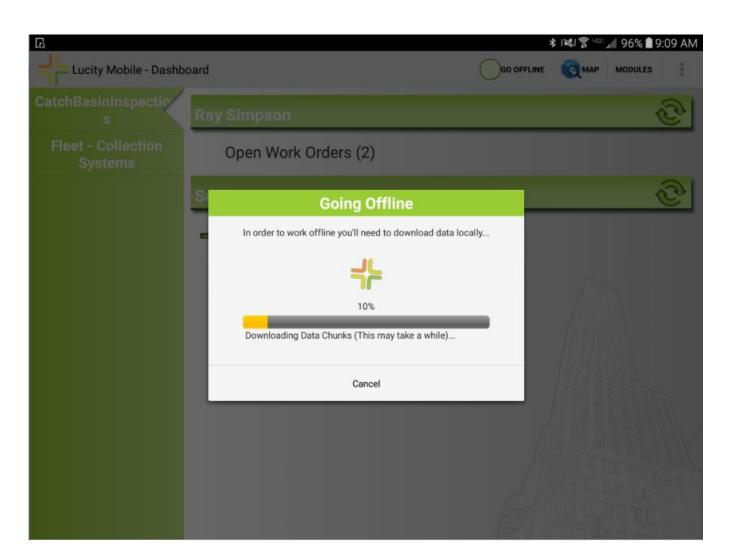
Other processes



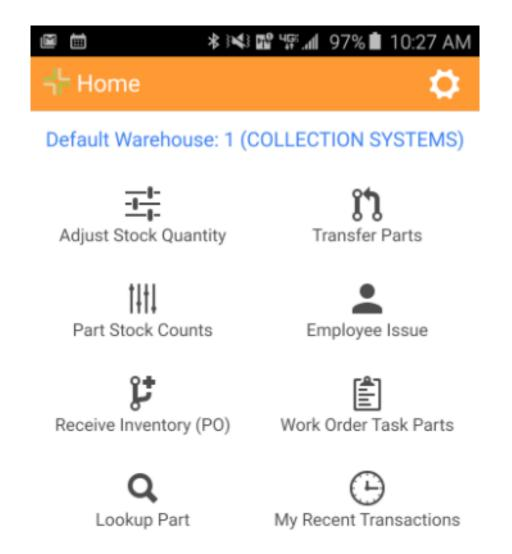
BMP Asset inspections

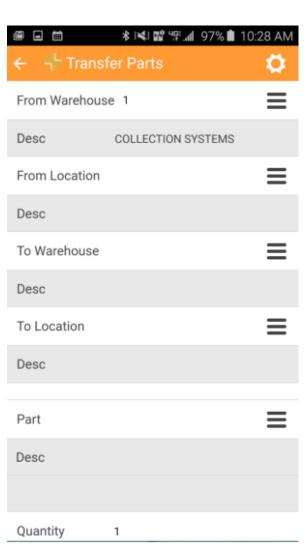
Nasal ranger tests

Offline mode



Warehouse App





Struggles

- Photo trickery
- Linked documents
- Cell Service
- Users staying logged in.
- Offline mode setup
- Default views

Questions?

Contact Info

Jerry Biedenbender, GIS Coordinator

SD1

1045 Eaton Drive

Fort Wright, KY 41017

859-547-1655

jbiedenbender@sd1.org